

**GOLD COAST INVESTMENT SHOWCASE CONFERENCE** 

# Advancing the Koongie Park Copper/Zinc project in north-eastern WA

23 JUNE 2022





The information contained in this presentation has been prepared by AuKing Mining Limited (AKN). This presentation is not an offer, invitation, solicitation or other recommendation with respect to the subscription for, purchase or sale of any securities in AKN. This presentation has been made available for information purposes only and does not constitute a prospectus, short form prospectus, profile statement or offer information statement. This presentation is not subject to the disclosure requirements affecting disclosure documents under Chapter 6D of the Corporations Act. While the information contained in this presentation has been prepared in good faith, neither AKN nor any of its Directors, officers, employees, agents or advisors give any representation or warranty, express or implied, as to the fairness, accuracy, completeness or correctness of the information, opinions and conclusions contained in this presentation. Accordingly, to the maximum extent permitted by law, none of AKN, its Directors, officers, employees, agents, advisers, nor any other person accepts any liability whether direct or indirect, express or limited, contractual, tortuous, statutory or otherwise, in respect of the accuracy or completeness of the information or for any of the opinions contained in this presentation or for any errors, omissions or misstatements or for any loss, howsoever arising, from the use of this presentation. This presentation may contain statements that may be deemed 'forward-looking statements. Forward risks, uncertainties and other factors, many of which are outside the control of AKN, can cause actual results to differ materially from such statements. Such risks and uncertainties include, but are not limited to, commodity price volatility, increased production costs and variances in ore grade recovery rates from those assumed in mining plans, as well as political and operational risks and governmental regulation and judicial outcomes. AKN makes no undertaking to update or revise such statements but has made every endeavour to ensure that they are fair and reasonable at the time of making the presentation. Investors are cautioned that any forward-looking statements are not guarantees of future performance and that actual results or developments may differ materially from those projected in any forwardlooking statements made. Exploration priorities change with increased data and knowledge, as such targets and concepts outlined in this presentation may or may not be tested or be tested by different means.

#### **Competent Persons' Statements**

The information in this report that relates to exploration results at the Koongie Park Project (both current and historic) is based on information compiled by Mr Ian Hodkinson who is a member of the Australian Institute of Geoscientists and the Society for Geology Applied to Mineral Deposits. Mr Hodkinson is a non-executive director of AuKing Mining Limited and has sufficient experience which is relevant to the style of mineralisation and type of deposit under consideration and to the activity which they are undertaking to qualify as a Competent Person as defined in the 2012 Edition of the 'Australasian Code for Reporting of Exploration Results, Mineral Resources and Ore Reserves.' Mr Hodkinson consents to the inclusion in the report of the matters based on his information in the form and context in which it appears.

The information in this report that relates to Mineral Resources at the Koongie Park Project is based on information compiled by Mr David Williams who is a member of the Australian Institute of Geoscientists. Mr Williams is a Principal Consultant Geologist (Brisbane) of CSA Global and has sufficient experience which is relevant to the style of mineralisation and type of deposit under consideration and to the activity which they are undertaking to qualify as a Competent Person as defined in the 2012 Edition of the 'Australasian Code for Reporting of Exploration Results, Mineral Resources and Ore Reserves.' Mr Williams consents to the inclusion in the report of the matters based on his information in the form and context in which it appears. The information relating to the Mineral Resources at the Koongie Park Project is extracted from the Independent Resource Estimate Report of CSA Global dated 4 April 2022, a full version of which is available to view on the AKN website www.aukingmining.com.

This presentation has been authorised by Paul Williams, Chief Executive Officer.

#### KOONGIE PARK PROJECT Halls Creek Region

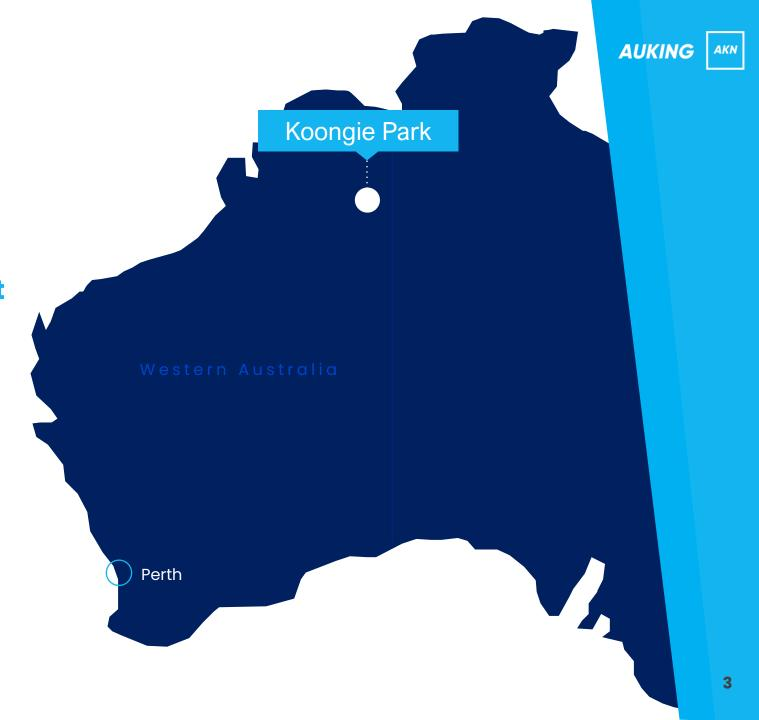
Auking Mining (ASX:AKN) is the majority (75%) owner of the Koongie Park Copper/Zinc Project in north-eastern Western Australia.

JORC Resource 2012

8.9 Mt

Cu Zn Au Ag Pb

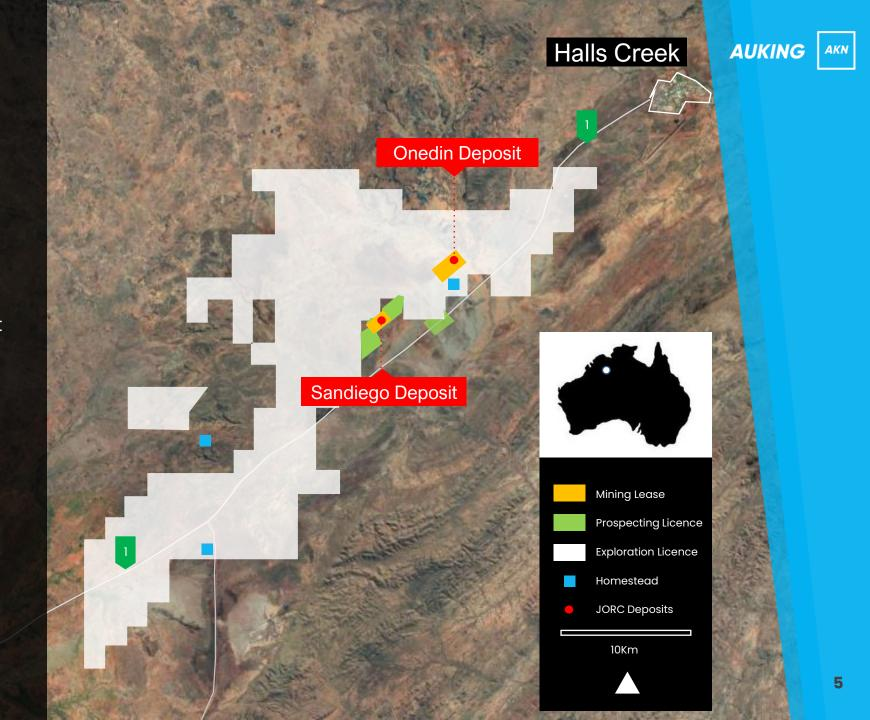
1.01% 3.67% 0.16g/t 32g/t 0.77%





### Exploration campaigns since June 2021:

- 30% upgrade of previous JORC 6.8Mt resource estimate. Almost the entire resource is now in the Indicated classification
- Potential discovery of significant cobalt mineralisation
- Potential to establish an open-pit mine at Onedin Deposit and to extend resources at Sandiego Deposit.



### DRILLING RESULTS 2021 PROGRAM

6,500m drilling program (29 RC and diamond holes) in late 2021 returned outstanding copper, zinc, silver and other assays including:

- (AOWB003) 124m @ 1.03% Cu, 1.08% Zn, 1.59% Pb and 50g/t Ag from 8m
- · (AORD001) 106m @ 0.53% Cu, 2.69% Zn, 10g/t Ag
- (AORD004) 105m @ 1.94% Cu, 0.76% Zn, 55g/t Ag including 16m @ 10.2% Cu, 1.03% Zn, 316g/t Ag

Refer ASX releases 4 October 2021 and 21,24 February 2022 for full details of these results







### DRILLING RESULTS 2021 PROGRAM

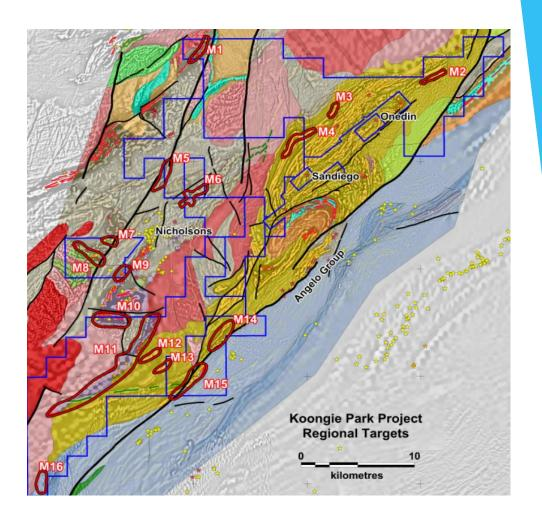
## Regional high priority target areas (16 in total) from Southern Geoscience Consultants survey.

Detailed summary of historic aerial and land-based geophysics identified high-priority target areas.

Target areas to be assessed with a view to exploration drilling later in 2022.

Several companies hold significant tenure packages in the region including Pantoro, IGO, Meteoric Resources, Cazaly Resources, Hexagon Energy.

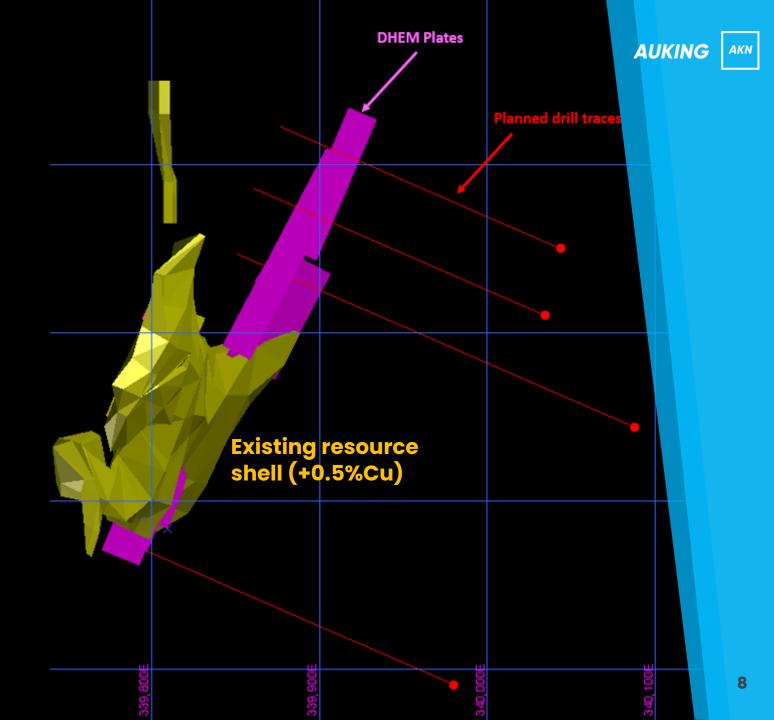
Pantoro (ASX:PNR) operates its Nicolsons gold mine just to the east of E80/4957 (nearby Lamboo Station).

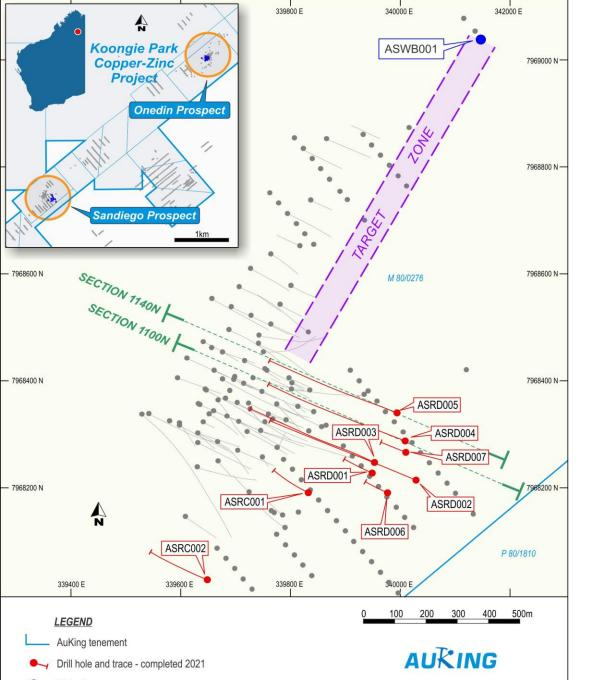


# **2022 EXPLORATION AND DEVELOPMENT SANDIEGO**

#### Testing downhole geophysics anomaly

- Certain holes drilled by AKN last year were subject to a downhole geophysics survey in March 22
- A strong conductive source was discovered, offset to the north-east of existing Sandiego deposit
- Plan to drill 3-4 holes of 450-550m depth to test this conductive source





Historic drill and trace

SANDIEGO PROSPECT

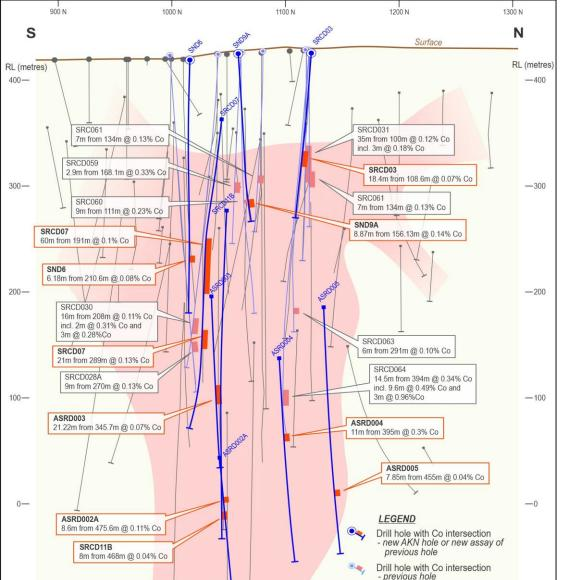
**DRILL HOLE PLAN** 

#### **KOONGIE PARK PROJECT**

#### 2022 EXPLORATION AND DEVELOPMENT SANDIEGO

#### Test 700m target zone to north of known mineralisation.

- Drill hole ASWB001 contained near-surface Cu grade mineralisation.
- The Cu mineralisation displayed the now typical Sandiego geochemical association with elevated Co and Ce/La/Y grades.
- This allows a largely untested target zone to be delineated between the main area of drilling at Sandiego and the new discovery.
- 7 RC drill holes are proposed to a total depth of 150m in order to test this potential mineralized zone.



Zone of mineralisation

SANDIEGO PROSPECT DRILL HOLE LONG SECTION - 1000E, (COBALT)

Surface drillhole collar & trace Pierce point drill hole trace

#### **KOONGIE PARK PROJECT**

# 2022 EXPLORATION AND DEVELOPMENT SANDIEGO

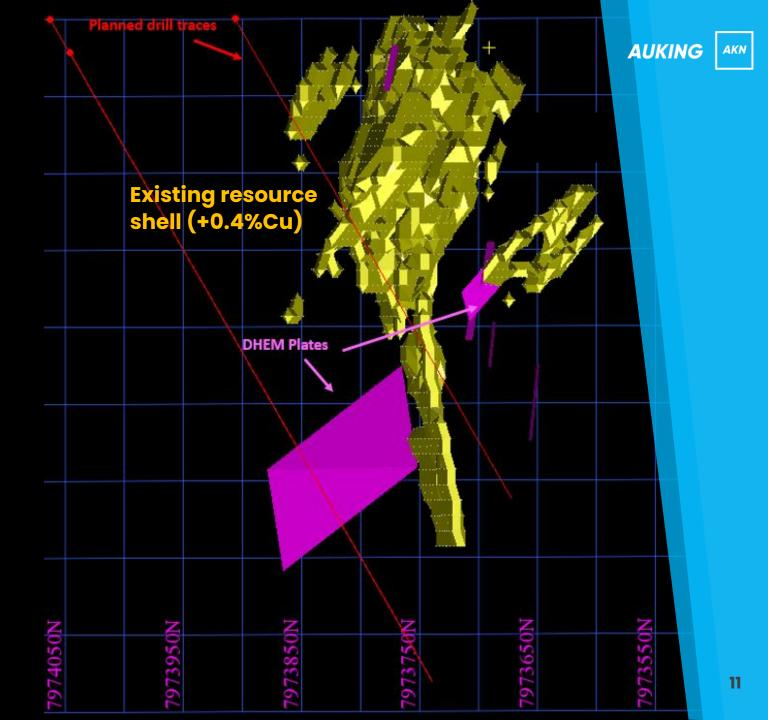
#### Further assessment of cobalt mineralisation

- Significant zones of Co mineralisation across the Sandiego deposit – based on drilling last year and earlier results.
- Co was not assayed in drilling programs prior to 2010. AKN re-assayed remnant core samples from those pre-2010 programs.
- Co mineralisation was identified in all 8 drill holes that were recently sampled.
- Co mineralisation is not currently included in the latest Koongie Park resource estimate.

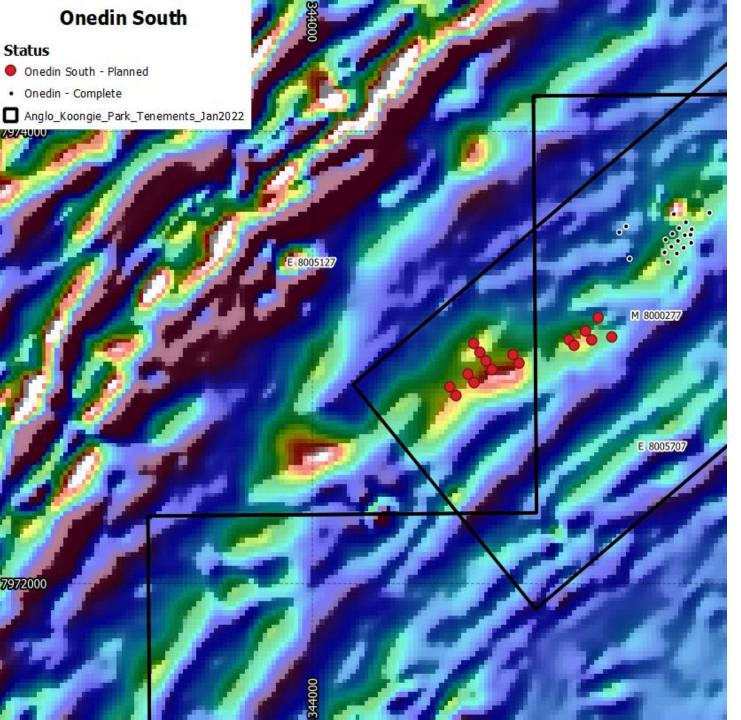
# KOONGIE PARK PROJECT 2022 EXPLORATION AND DEVELOPMENT ONEDIN

#### Testing downhole geophysics anomaly

- Certain holes drilled by AKN last year were subject to a downhole geophysics survey in March 22.
- A strong conductive source was discovered, offset to the south-west of existing Onedin deposit.
- Plan to drill 3-4 holes of 450m depth to test this conductive source.



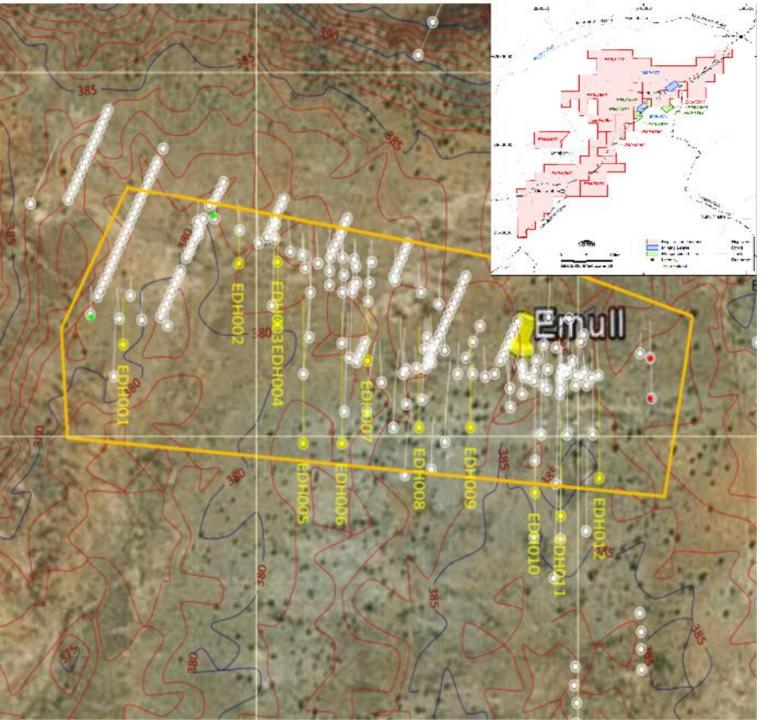




#### **KOONGIE PARK PROJECT 2022 EXPLORATION AND DEVELOPMENT ONEDIN**

#### Test nearby geophysics anomaly.

- Two clear magnetic anomalies have been identified along trend approx 500m south of the Onedin deposit.
- These areas will be the subject of up to 16 RC drill holes to a total of 3200m of drilling.



#### **2022 EXPLORATION AND DEVELOPMENT EMULL DRILLING**

#### Significant drilling program proposed for Emuli prospect (E80/4957).

- 10-12 holes up to max 250m depth.
- Heritage access approval has been obtained and drilling will commence shortly.
- Drilling is targeting shallow mineralisation previously intersected by Northern Star Resources between 2005-2009.

# 2022 EXPLORATION AND DEVELOPMENT ONEDIN METALLURGY

#### Onedin metallurgical testwork program

- Parameters of the testwork program have been finalised seeking to identify suitable processing solution for the near-surface oxide and transition ores at Onedin.
- Testwork commenced in March 22, in conjunction with specialist Perth-based laboratory.
- Initial results confirm existence of secondary carbonate species in the Onedin mineralisation, and recoveries for Cu, Zn and other minerals >75%.
- Currently working on lower-grade near surface material, subject to heavy weathering. This
  material is dominated by Fe oxide/hydroxide material.
- AKN proposes to utilise the AmmLeach® ammonia leaching process as part of this metallurgical assessment.
- AKN has registered this program with Commonwealth R&D tax incentive program.

#### WHY AUKING?



Halls Creek Location



Low market capitalisation for 9Mt resource



Highly
Prospective
2022 Drilling
Program



Strong
Copper-ZincCobalt
marketability





#### **CONTACT DETAILS**

Auking Mining Ltd Level 22, 127 Creek Street, Brisbane QLD 4000 Office: +61 7 3535 1208

Paul Williams: +61 419 762 487 Email: p.williams@aukingmining.com www.aukingmining.com



#### AKN

#### **CORPORATE SNAPSHOT**



**Dr Mark Elliott**Non-Executive Chairman



**Shizhou Yin**Non-Executive Director



Paul Williams
Chief Executive Officer



**Ian Hodkinson** Non-Executive Director



**Peter Tighe**Non-Executive Director



**Chris Bittar**Exploration Manager

**Shares on issue** 

102.5 million

16 June 2022

**Market Capitalisation** 

\$8.1 million

16 June 2022

Cash

\$4 million

16 June 2022

**Top 20 Shareholders** 

38.9%

#### **APPENDIX 1**

#### **KOONGIE PARK JORC RESOURCES**

#### **ONEDIN MINERAL RESOURCE ESTIMATE & METAL TONNES**

CSA Global provided a full updated resource estimate of the Koongie Park resources (in accordance with the JORC 2012 reporting standards) and this was released to ASX on 7 April 2022. Set out below is the full resource details (Onedin below and Sandiego on next slide):

# SOURCE

Zone	Classification	Tonnes Mt	Copper %	Zinc %	Gold (g/t)	Silver g/t	Lead %
Cu Dominant	Indicated	1.5	1.1	0.6	0.2	47	1.2
	Inferred	-	-	-	-	-	-
Zn Dominant	Indicated	3.3	0.5	4.3	0.1	34	1.0
	Inferred	-	-	-	-	-	-
Resource Total and Grades		4.8	0.7	3.2	0.1	38	1.1

# METAL TONNES

Zone	Classification	Tonnes Mt	Copper %	Zinc %	Gold (g/t)	Silver g/t	Lead %
Cu Dominant	Indicated	1.5	16,500	9,000	9,600	2,27	18,000
Cu Dominant	Inferred	-	-	-	-	-	-
7. Dominant	Indicated	3.3	16,500	141,900	10,600	3.61	33,000
Zn Dominant	Inferred	-	-	-	-	-	_
Total Metal Tonnes		4.8	33,000	150,900	20,200	5.88	51,000

Note: (1) Reported tonnes and grade are rounded

(2) Reporting cut-off grades of 0.4% Cu and 1% Zn have been applied to the Onedin Deposit

#### **APPENDIX 1**

#### **KOONGIE PARK JORC RESOURCES**

#### **SANDIEGO MINERAL RESOURCE ESTIMATE & METAL TONNES**

Ш	
U	
Č	
O	
S	
Щ	

#### **Tonnes** Copper **Zinc** Gold **Silver** Lead (g/t)**Zone** Classification Mt g/t 1.7 2.3 0.8 0.3 0.2 18.0 Indicated Cu Dominant 0.3 1.6 5.0 0.0 Inferred 3.0 0.2 2.0 Subtotal 2.2 1.1 0.3 16.0 0.1 Indicated 2.0 0.6 7.3 0.1 35.0 0.7 **Zn Dominant** 6.1 Inferred 0.1 0.2 0.1 10.0 0.1 Subtotal 2.1 0.6 7.3 0.1 34.0 0.7 **Resource Total and Grades** 4.1 1.4 4.3 0.2 25.0 0.4

Zone	Classification	Tonnes Mt	Copper %	Zinc %	Gold (g/t)	Silver g/t	Lead %
Cu Dominant	Indicated	1.7	39,100	13,600	16,400	0.98	3,400
	Inferred	0.3	4,800	9,000	1,900	0.05	0
	Subtotal	2.0	43,900	22,600	18,300	1,03	3,400
Zn Dominant	Indicated	2.0	12,000	146,000	6,400	2.25	14,000
	Inferred	0.1	200	6,100	300	0.03	100
	Subtotal	2.1	12,200	152,100	6,700	2.28	14,100
Total Metal Tonnes			56,100	174,700	25,000	3.31	17,500

(1) Reported tonnes and grade are rounded(2) Reporting cut-off grades of 0.8% Cu and 3% Zn have been applied to the Sandiego Deposit